

Invited to England

JOD no.: 2006-15852

© TFL from the London Transport Museum Collection.

The ferocious nature and expense of World War II left Great Britain depleted. It no longer had the money needed to maintain its vast empire or enough workers to run the country's essential services. The British Government realised that encouraging immigration from its Commonwealth countries was a necessary step to help to rebuild the country.

In 1948, the British Nationality Act allowed all British subjects the right to travel to and settle in the United Kingdom. The Empire Windrush brought one of the first wave of Caribbean migrants to the UK. The Windrush set sail from Kingston, Jamaica on 24th May 1948 with 492 official passengers (a mixture of Trinidadians, Jamaicans, Barbadians and Bermudans) as well as a number of troops, lower deck passengers and a few stowaways.

The Santa Maria is one of a number of ships who brought people from the Caribbean to the UK to be part of rebuilding the Mother Country.



The Journey

JOD no.: P67110CT

From 1947, thousands of individuals and families made their way from the Caribbean to England. Initially, many came by ship, on a long arduous journey. Later, many came by plane, a much quicker and easier journey.

Some of the ship's that people came to England on were:

- SS Almanzora
- SS Ormonde
- HMT Empire Windrush
- MS Oranjestad
- RMS Ariguani

- SS Antilles
- SS Ascania
- SS Begoña
- SS Bonita
- SS Cavina
- SS Colombie
- SS Flandre
- SS Gascogne
- SS Irpinia
- SS Matina
- SS Montserrat
- SS Oranje Nassau
- SS Windward Islands

Those who came by plane often remember the distinctive BOAC branding of the company.

Panage No. 524

United Kingdom

SEA ARRIVAL CARD

Merchant Shipping Act, 1906

All British subjects (or Commonwealth citizens) British protected persons, or citizens of the Republic of Ireland are required to furnish the Master with the information specified on this card before landing.

3388 2 *Por the purpose of this card the United Kingdom is to be taken to include the Channel Inleads and the Init of Man.	10. Occupation or profession ENGINEER (Please also indicate nature or initials of any professional, technical, or scientific qualifications or degrees.)	9. Status : (Please mark appropriate box with a cross) Accompanied by husband or wife Child aged 1-12 Not accompanied by husband or wife Infant	7. Age 2.3 8. Male X Female	LONDON	6. Proposed address in the United Kingdom: 18 GORDON ROAD, SE15	Perminient residence for the purpose of question S'means residence for more than a year. If in United Kingdom, please state whether England, Wales, Scotland, Northern Ireland, the Channel Islands or the Isle of Man.	5. Country of : (a) last permanent residence	4. Port of : (a) embarkationKINGSTON (b) arrivalTILABURY	 Date of arrival .22, 06, 1948. Vessel M.V. "EMPIRE WINDRUSH" 	L Name BAKER CHARLES (Surname) (Other names) PLAASE USE BLOCK CAPITALS
										For official use

THANK YOU

P.R. 5

Arrival Card

Images provided by members of the Caribbean Social Forum.

Traveling to England required a passport and an arrival card.

Both give a picture of the individual making that journey, including details of where they are coming from, where they are going to and their profession.



Working in London

JOD no.: 1998-18597

© TFL from the London Transport Museum Collection.

In the post-war years, there was a drive to recruit from the Caribbean to help rebuild the British economy. In particular, the construction sector and services sector were short of staff. The most famous examples of services recruiting from the Caribbean were the newly created NHS and the public transport sector.

Many of those who came from the Caribbean for work faced racism, discrimination and structural inequality and struggled to find work that reflected their qualifications. The contribution of these individuals to the British economy is undeniable.



Flag of Antigua and Barbuda

Parishes/states/provinces

Capital
Piggotts
Saint John's
Bolands
Falmouth
Parham
Freetown
Codrington
N/A

Key Places

- 1. Betty's Hope Historic Sugar Plantation
- 2. Cades Reef
- 3. Coolidge Cricket Ground
- 4. Devil's Bridge
- 5. Dickenson Bay
- 6. Heritage Quay
- 7. Prickly Pear Island
- 8. Shirley Heights
- 9. Sir Vivian Richards Stadium
- 10. Stingray City

National Dish Fungee and Pepperpot

Official Language English



Flag of Barbados

Parishes/states/provinces

Parish	Capital
Christ Church	Oistins
St Andrew	Greenland
St George	Bulkeley
St James	Holetown
St John	Four Roads
St Joseph	Bathsheba
St Lucy	Crab Hill
St Michael	Bridgetown
St Peter	Speightstown
St Philip	Six Roads
St Thomas	Hillaby

Key Places

- 1. Bridgetown
- 2. Crane Beach
- 3. Harrison's Cave
- 4. Carlisle Beach
- 5. Bathsheba
- 6. St Lawrence Gap
- 7. Oistins
- 8. Hunte's Garden
- 9. Garrison racetrack
- 10. Speightstown

National Dish

Cou-cou and flying fish

Official Language

English, majority of residents speak Bajan



Flag of Bahamas

Parishes/states/provinces

Abaco

Acklins

Andros Island

Cat Island

Crooked Island

Eleuthera

Exuma

Grand Bahama

Inagua

Long Island

Mayaguana

New Providence

San Salvador Island

Key Places

- 1. Nassau
- 2. Briland
- 3. Port Lucaya Marketplace
- 4. Marsh Harbour
- 5. Green Turtle Cay
- 6. Bimini
- 7. Wyannie Malone Historical Museum
- 8. Bay Street
- 9. Pompey Square
- 10. The Fish Fry

National Dish

Conch

Official Language

English, but many residents speak Bahamian Creole



Flag of Cuba

Parishes/states/provinces

Parish
Pinar del Río
Havana
Matanzas
Villa Clara
Ciego de Ávila
Las Tunas
Holguín
Guantánamo

Capital Artemisa Mayabeque Cienfuegos Sancti Spíritus Camagüey Granma Santiago de Cuba Isla de la Juventud

Key Places


- 1. Habana Vieja (Old Havana)
- 2. Catedral de San Cristobal
- 3. Varadero
- 4. Jardines del Rey
- 5. Parque Nacional Viñales
- 6. Baracoa
- 7. El Yunque
- 8. Museo Municipal
- 9. Malecon
- 10. Santa Clara

National Dish

Ropa Vieja

Language

Cuban Spanish



Flag of Dominica

Parishes/states/provinces

Name
Saint Andrew
Saint David
Saint George
Saint John
Saint Joseph
Saint Luke
Saint Mark
Saint Patrick
Saint Paul
Saint Peter

Capital Marigot **Castle Bruce** Roseau Portsmouth Saint Joseph Pointe Michel Soufrière Berekua Pont Cassé Colihaut

Key Places

- 1. Cabrits National Park
- 2. Kalinago Barana Autê Cultural Village
- 3. Morne Diablotin
- 4. Rosalie
- 5. Waitukubuli National Trail
- 6. Batbibou Beach
- 7. Berukua Cathedral
- 8. Calibishie
- 9. Roseau
- 10. Soufrière

National Dish

Mountain Chicken

Official Language

English, but a French patois is commonly spoken



Flag of Dominican Republic

Parishes/states/provinces

Parish **A**zua Barahona **Distrito** Nacional Flías Piña Espaillat Hermanas Mirabal La Altagracia La Vega Monseñor Nouel Monte Plata Peravia Samaná San Cristóbal San Juan Santiago Santo Domingo

Capital Baoruco Daiabón Duarte **Fl Seibo** Hato Mayor Independencia La Romana María Trinidad Sánchez Monte Cristi Pedernales Puerto Plata Sánchez Ramírez San José de Ocoa San Pedro de Macorís Santiago Rodríguez Valverde

Key Places

- 1. Bahia de las Aguilas
- 2. Jaragua National Park
- 3. Constanza
- 4. Los Patos
- 5. Monte Cristi
- 6. Buen Hombre
- 7. Barahona
- 8. Larimar Mines
- 9. Las Salinas Salt Mine
- 10. Pico Duarte

National Dish

La Bandera

Official Language

Spanish



Flag of Guadeloupe

Parishes/states/provinces

Urban Area	Island	
Pointe-à-Pitre	Grande-Terre	
	and Basse-Terre	
Basse-Terre	Basse-Terre	
Sainte-Anne	Grande-Terre	
Petit-Bourg	Basse-Terre	
Le Moule	Grande-Terre	

Key Places


- 1. Guadeloupe National Park
- 2. Plage de Grande Anse
- 3. Jardin Botanique de Deshaies
- 4. Mémorial ACTe
- 5. Terre-de-Haut Island
- 6. Pointe-a-Pitre
- 7. Le Gosier
- 8. Sainte-Anne
- 9. Louise Delgres Fort
- 10. Malendure

National Dish

Porc Colombo

Official Language

French; Antillean Creole is also spoken



Flag of Martinique

Parishes/states/provinces

Martinique is divided into four arrondissements and 34 communes. It had also been divided into 45 cantons, but these were abolished in 2015. The four arrondissements of the island, with their respective locations, are as follows:

- 1. Fort-de-France. Besides the capital, it includes the communities of Saint-Joseph and Schœlcher.
- 2. La Trinité: contains the communities of La Trinité, Ajoupa-Bouillon, Basse-Pointe, Le Gros-Morne, Le Lorrain, Macouba, Le Marigot, Le Robert and Sainte-Marie.
- 3. Le Marin: includes the communities of La Marin, Les Anses d'Arlet, Le Diamant, Ducos, Le François, Rivière-Pilote, Rivière-Salée, Sainte Anne, Sainte-Luce, Saint-Esprit, Les Trois-Îlets, and Le Vauclin.
- 4. Saint-Pierre: its communities include Le Carbet, Case-Pilote-Bellefontaine, Le Morne-Rouge, and Le Prêcheur.

Key Places

- 1. Balata Botanical Garden
- 2. Les Salines
- 3. Fort-de-France
- 4. Cathédrale Saint-Louis
- 5. Village de la Poterie des Trois-Ilets
- 6. Maison de la Canne
- 7. Mount Pelée
- 8. Pitons du Carbet
- 9. Gorges de la Falaise
- 10. Saint-Pierre

National Dish

Grilled Snapper with creole sauce

Official Language

French and Martinican Creole



Flag of Grenada

Parishes/states/provinces

Parish	Capital
Saint Andrew	Grenville
Saint David	Saint David is the only parish without a capital city
Saint George	St. George's
Saint John	Gouyave
Saint Mark	Victoria
Saint Patrick	Sauteurs

The two islands of the Grenadines have the status of dependency.

Carriacou	Hillsborough
Petite Martinique	North Village
Grenada	St. George's

Key Places

- 1. Hog Island
- 2. The Carenage
- 3. Gouyve
- 4. Sauteurs
- 5. Grenada Fish Market
- 6. Prickly Bay Marina
- 7. Black Bay Beach
- 8. Dougaldston Spice Estate
- 9. Grand Etang National Park
- 10. Mount St Catherine

National Dish

Oil Down

Official Language English, Granadian Creole



Flag of Guyana

Parishes/states/provinces

-	- •
Name	Region
Georgetown	Demerara-Mahaica
Linden	Upper Demerara-Berbice
New Amsterdam	East Berbice-Corentyne
Corriverton	East Berbice-Corentyne
Bartica	Cuyuni-Mazaruni
Mahaica	Demerara-Mahaica
Rose Hall	East Berbice-Corentyne
Parika	Essequibo Islands-West Demerara
Triumph	Demerara-Mahaica
Uitvlugt	Essequibo Islands-West Demerara

Key Places

- 1. Georgetown
- 2. Linden
- 3. Gluck Island
- 4. Kanuku Mountains
- 5. Bartica
- 6. Essequibo River
- 7. New Amsterdam
- 8. Port Mourant
- 9. Kaieteur National Park
- 10. Parika

National Dish

Pepperpot

Language

English and Guyanese Creole



Flag of Haiti

Parishes/states/provinces

Capital Cities
Port-de-Paix
Cap-Haïtien
Fort-Liberté
Gonaïves
Hinche
Port-au-Prince
Jérémie
Miragoâne
Les Cayes
Jacmel

Key Places

- 1. Amiga Island
- 2. Cathedral Notre-Dame
- 3. Jardin Botanique des Cayes
- 4. Citadelle
- 5. Macaya National Park
- 6. Jacmel
- 7. Grand Rue
- 8. Citadelle Laferrière
- 9. Promenade du Bord de Mer
- 10. Marché de Fer

National Dish

Griyo

Official Language Haitian Creole and French



Flag of Jamaica

Parishes/states/provinces

Cornwall County Hanover Saint Elizabeth Saint James Trelawny Westmoreland

Middlesex County

Clarendon Manchester Saint Ann Saint Catherine Saint Mary

Surrey County Kingston Portland Saint Andrew Saint Thomas **Capital** Lucea Black River Montego Bay Falmouth Sayanna-la-Mar

Capital May Pen Mandeville St. Ann's Bay Spanish Town Port Maria

Capital Kingston Port Antonio Halfway Tree Morant Bay

Key Places


- 1. Dunn River Falls and Park, Ocho Rios
- 2. Negril
- 3. Blue Mountains
- 4. Martha Brae River
- 5. Port Antonio
- 6. Falmouth
- 7. Greenwood Great House
- 8. Emancipation Park
- 9. Nanny's Monument
- 10. Port Royal

National Dish

Ackee and salt fish

Language

Patwa and Jamaican Creole





Flag of Montserrat

Parishes/states/provinces

Parish

Saint Peter Little Bay – Brades

Saint Georges Parish

Saint Anthony Parish Plymouth

Key Places


- 1. Soufrière Hills Volcano
- 2. Jack Boy Hill
- 3. Rendezvous Bay
- 4. Redonda
- 5. Centre Hills
- 6. Montserrat National Museum
- 7. Runaway Ghaut
- 8. Montserrat Cultural Centre
- 9. Garibaldi Hill
- 10. Soldier Ghaut

National Dish

Goat Water

Language

English; Montserrat Creole



Flag of Saint Lucia

Parishes/states/provinces

Castries

Anse Laraye

Soufriere

Choiseul

Laborie

Vieux Fort

Micoud

Praslin

Dennery

Dauphin

Gros-ilet

Key Places

- 1. Castries
- 2. The Pitons
- 3. Soufriere
- 4. Marigot Bay
- 5. Church of the Assumption of the Blessed Virgin Mary
- 6. Morne Coubaril Historical Adventure Park
- 7. Sulphur Springs Park
- 8. Pigeon Island National Park
- 9. Rodney Bay Village
- 10. Morne Fortuné

National Dish

Green fig and saltfish

Language

St Lucian Creole French (Patwa)



Flag of St Kitts and Nevis

Parishes/states/provinces

Parishes

Christ Church Nichola Town Saint Anne Sandy Point Saint George Basseterre Saint John Capisterre Saint Mary Cayon Saint Paul Capisterre Saint Peter Basseterre Saint Thomas Middle Island Trinity Palmetto Point Saint George Gingerland Saint James Windward Saint John Figtree Saint Paul Charlestown Saint Thomas Lowland

Capital

Nichola Town Saint Kitts Sandy Point Town Saint Kitts Basseterre Saint Kitts Dieppe Bay Town Saint Kitts Saint Kitts Cavon Saint Paul Capisterre Saint Kitts Monkey Hill Saint Kitts Middle Island Saint Kitts Trinity Saint Kitts Market Shop Nevis Newcastle Nevis Figtree Nevis Charlestown Nevis Cotton Ground Nevis

Island

Key Places


- 1. St Kitts railway (Sugar train)
- 2. Brimstone Hill Fortress
- 3. Mount Liamuiga
- 4. Saddlers Village
- 5. Timothy Hill
- 6. Bay Road
- 7. Warner Park Stadium
- 8. Brinley Gold distillery
- 9. Frigate Bay
- 10. Basseterre

National Dish

Stewed saltfish

Language

English; Saint Kitts Creole



Flag of Saint Vincent

and The Grenadines

Parishes/states/provinces

Departments Charlotte Parish Grenadines Parish Saint Andrew Parish Saint David Parish Saint George Parish Saint Patrick Parish Capital Georgetown Port Elizabeth Layou Chateaubelair Kingstown Barrouallie

Key Places

- 1. Admiralty Bay, Bequia
- 2. La Soufrière Volcano
- 3. Kingstown, St Vincent
- 4. Fort Charlotte
- 5. St. Vincent Botanical Gardens
- 6. Carib rock
- 7. Barrouallie
- 8. Canouan
- 9. Union Island
- 10. Falls of Baleine

National Dish

Roasted breadfruit

Language

English; Vincentian Creole



Flag of Trinidad and Tobago

Parishes/states/provinces

Caroni

Mayaro

Nariva

Saint Andrew

Saint David

Saint George

Saint Patrick

Victoria

Key Places

- 1. Port of Spain
- 2. Maracas Bay
- 3. Asa Wright Nature Centre & Lodge
- 4. Pigeon Point Heritage Park
- 5. Queen's Park Savannah
- 6. National Museum and Art Gallery
- 7. Little Tobago Island
- 8. Mount St. Benedict Monastery
- 9. Fort King George
- 10. Tobago Museum

National Dish

Crab & Calaloo

Language

English; Trinidadian English Creole and Tobagonian English Creole